

To: Bernard Ching From: Leslie Cho and Carrie Murray

Alberta Transportation Stantec Consulting Ltd.

File: 123315222 Date: August 18, 2021

Reference: North Central Region, Stony Plain, Site NC33 - Highway 759:02 South of Tomahawk Spring 2021 Instrumentation Monitoring Report

#### 1.0 OBSERVATIONS

#### 1.1 FIELD PROGRAM AND INSTRUMENTATION STATUS

The Spring 2021 reading cycle consisted of instrument readings of one slope inclinometer (SI-1) and two pneumatic piezometers (PN-1 and PN-3). **Figure 1** attached provides a schematic of the site. The instruments were read by Owen Zhang, EIT and, Mahendran Senthooran, M.Eng., EIT on July 6, 2021.

The slope inclinometer (SI) was measured using an RST MEMS digital inclinometer probe with 0.5 m increments and handheld PC. Readings were taken based on cable markings in relation to the top of SI casing. The pneumatic piezometers (PN) were read with an RST Instruments C-109 Pneumatic Readout.

GPS coordinates of all instruments were obtained using a Garmin eTrex 10 handheld GPS unit.

#### 2.0 INSTRUMENTATION READINGS

#### 2.1 GENERAL

The slope inclinometer plots are attached and summarized in the following sections. Resultant plots in the A, B and X-direction along with rates of movement are provided for the SI. Piezometer results are also summarized in the following sections with resulting plots attached.

#### 2.2 ZONES OF MOVEMENT

No new movement zones were identified in the SI. The existing zone of movement is summarized in **Table NC33-1** along with the depth of movement, total movement, and maximum rate of movement. Directions of movement are referenced to the azimuth of the A+ groove in the slope inclinometer casing.

#### 2.3 MONITORING RESULTS

### 2.3.1 Slope Inclinometers

**SI-1** has a zone of movement from 3.1 m to 9.1 m below ground surface that has steadily cumulated 38 mm displacement since initialization in 2006. The An incremental movement of 4 mm was recorded during the current reading cycle corresponding to a rate of movement of about 5 mm/yr.

August 18, 2021 Bernard Ching Page 2 of 4

Reference: North Central Region, Stony Plain, Site NC33 - Highway 759:02 South of Tomahawk Spring 2021 Instrumentation

Monitoring Report

#### 2.3.2 Piezometers

**PN1** has increased by 1.0 m in piezometric level since the last reading in Fall 2020 and is within the historical trend since 2010.

**PN-3** has shown relatively consistent readings since its initiation in 2006 to May 2018. However, the Fall 2018 reading cycle showed a significant decrease in piezometric level by 4.4 m in PN3. The readings returned to the historic trend in fall 2019. The current piezometric level records 0.7 m increase in piezometric level compared to last reading in Fall 2020.

Table NC33-2 summarizes the PN readings for the Spring 2021 reading cycle.

#### 3.0 RECOMMENDATIONS

#### 3.1 FUTURE WORK

It is recommended that all instruments be read during the Spring 2022 reading cycle.

#### 3.2 INSTRUMENTATION REPAIRS

Currently, all operating instruments are in good condition.

Reference: North Central Region, Stony Plain, Site NC33 - Highway 759:02 South of Tomahawk Spring 2021 Instrumentation Monitoring Report

Table NC33-1: Spring 2021 Slope Inclinometer Reading Summary

Instrument Name	Date Initialized	Top of Casing Elevation (m) (aMSL) (1)	Coordinates <sup>(2)</sup> (UTM 11U, NAD1983) (m)		Total Cumulative Resultant	Maximum Rate of	Current	Date of	Incremental Movement Since	Current Rate of	Change in Rate of Movement
			Northing	Easting	Movement and Depth of Movement to Date (mm)	Movement (mm/yr)	Status	Previous Reading	Previous Reading (mm)	Movement (mm/yr)	Since Previous Reading (mm/yr)
SI-1	Aug 29, 2006	766.3	5912363	649336	38 mm over 3.1 m to 9.1 m depth in 1° direction	7 in May 2016	Operational	September 22, 2020	4	5	9

#### Notes:

- (1) aMSL = Above Mean Sea Level
- (2) Updated July 6, 2021 with approximate accuracy of ± 3 m.

### Table NC33-2: Spring 2021 Pneumatic Piezometer Reading Summary

Instrument Name	Date Initialized	Top of Casing Elevation (m) (aMSL) <sup>(1)</sup>	Coordinates <sup>(2)</sup> (UTM 11U, NAD1983) (m)		Tip Elevation	Current Status	Maximum Pore Pressure	Measured Pore Pressure	Piezometric Elevation (m) (Groundwater	Change in Piezometric Level Since
Name			Northing	Easting	(m) <sup>(1)</sup>		Flessule	(kPa)	Level)	Previous Reading (m)
PN-1 (30247)	Aug 29, 2006	766.2	5912363	649336	761.4	Operational	46 kPa; May 2007	27.1	764.2 (2.0 m bgs)	+1.0
PN-3 (30249)	Aug 29, 2006	765.1	5912362	649288	759.0	Operational	57 kPa; May 2009 and June 2012	41.1	763.9 (1.2 m bgs)	+0.7

#### Notes:

- (1) aMSL = Above Mean Sea Level
- (2) Updated July 6, 2021 with approximate accuracy of ± 3 m.

August 18, 2021 Bernard Ching Page 4 of 4

Reference: North Central Region, Stony Plain, Site NC33 - Highway 759:02 South of Tomahawk Spring 2021 Instrumentation

Monitoring Report

#### **CLOSING**

We trust this instrumentation report meets your requirements. If you have any questions, please do not hesitate to contact the undersigned.

**Stantec Consulting Ltd.** 

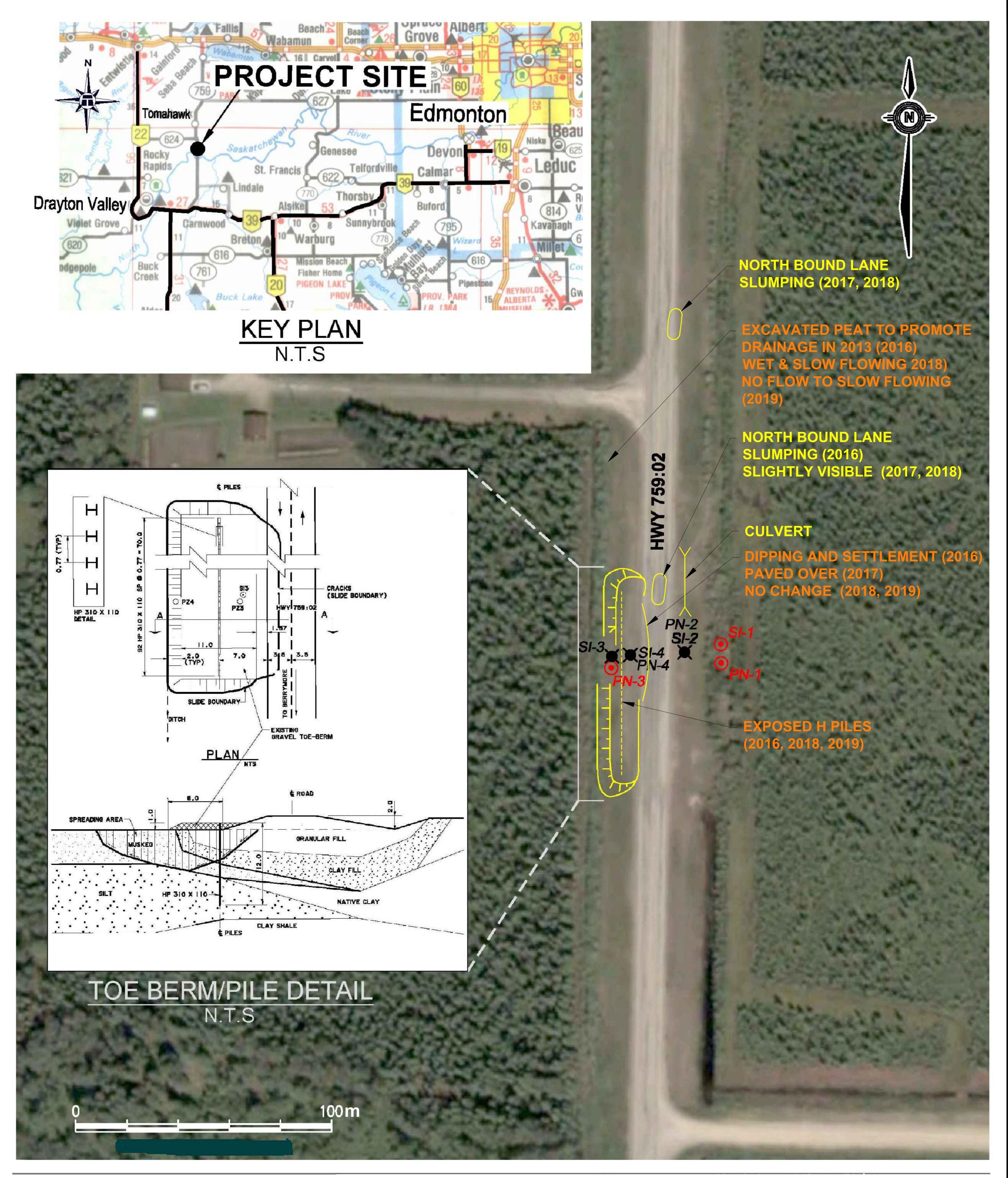
Leslie Cho M.Eng., P.Eng. Associate, Geotechnical Engineer Phone: 780-917-7403 leslie.cho@stantec.com

Attachment: Figure 1 – Site Plan

SI-01 Slope Inclinometer Plots

Pneumatic Piezometer Elevation vs. Time Plot

Carrie Murray M.Eng., P.Eng. Principal, Senior Geotechnical Engineer Phone: 780-917-7403 carrie.murray@stantec.com



## LEGEND

SLOPE INCLINOMETER SI

PNEUMATIC PIEZOMETER

**INSTRUMENT LOCATION** 

**DESTROYED INSTRUMENT** 

# NOTES

- 1. FEATURE LOCATIONS ARE APPROXIMATE.
- 2. INSTRUMENTS ARE SHOWN IN RED.
- 3. TOE BERM/PILE DETAIL AS PER A.T. DESIGN SKETCH (2012)

## **NOTES**

- 1. PREVIOUS OBSERVATIONS SHOWN IN YELLOW
- 2. 2019 OBSERVATIONS SHOWN IN ORANGE

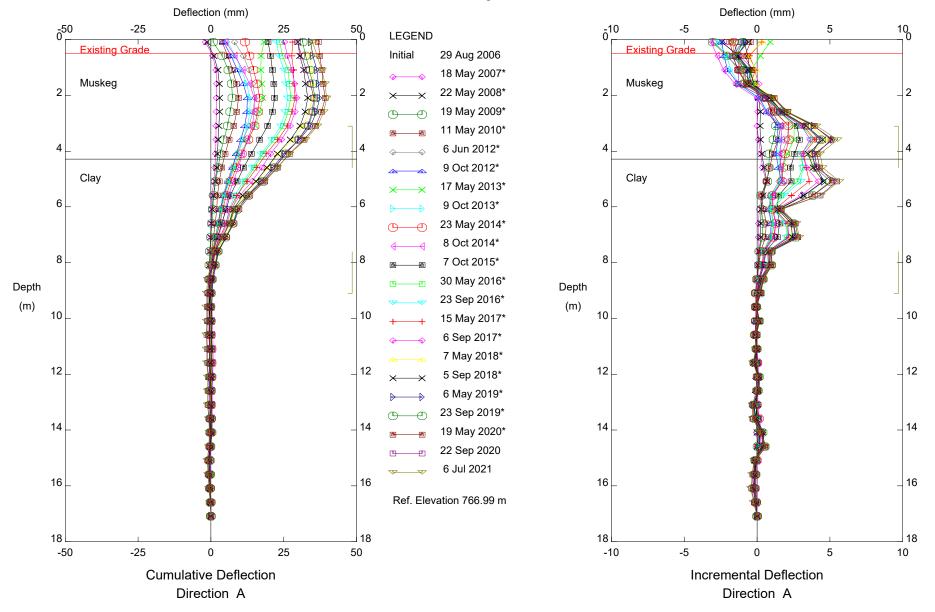


STANTEC CONSULTING 400-10220 103 AVENUE NW EDMONTON, ALBERTA, CANADA T5J 0K4

ALBERTA TRANSPORTATION GEOHAZARD MONITORING PROGRAM NC33 SOUTH OF TOMAHAWK **HWY 759:02 - SITE PLAN** 

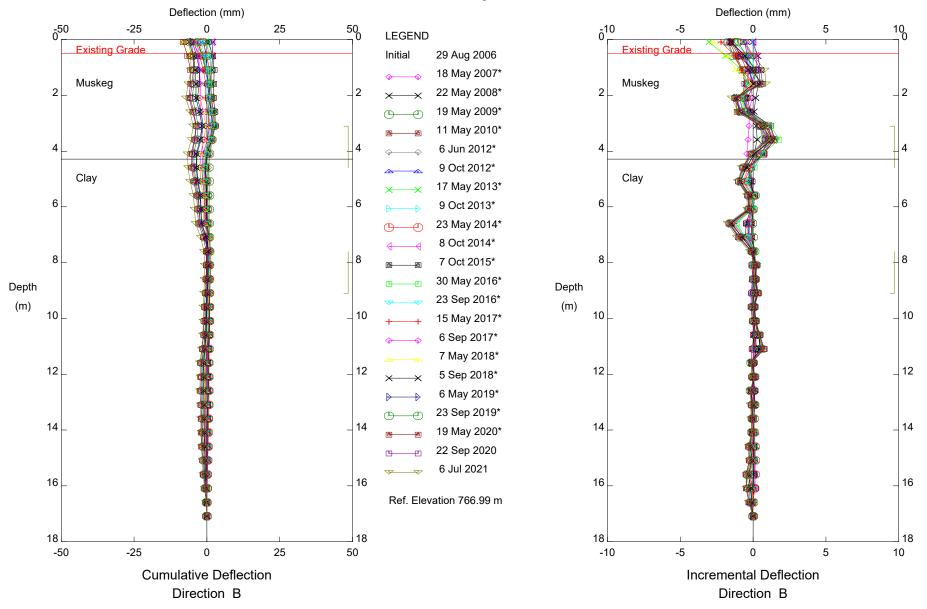
DRAWN WW	CHECK XL	APPROVE LC
DATE 16 JUL 2019	SCALE AS SHOWN	PROJECT # 123315222

FIGURE -1



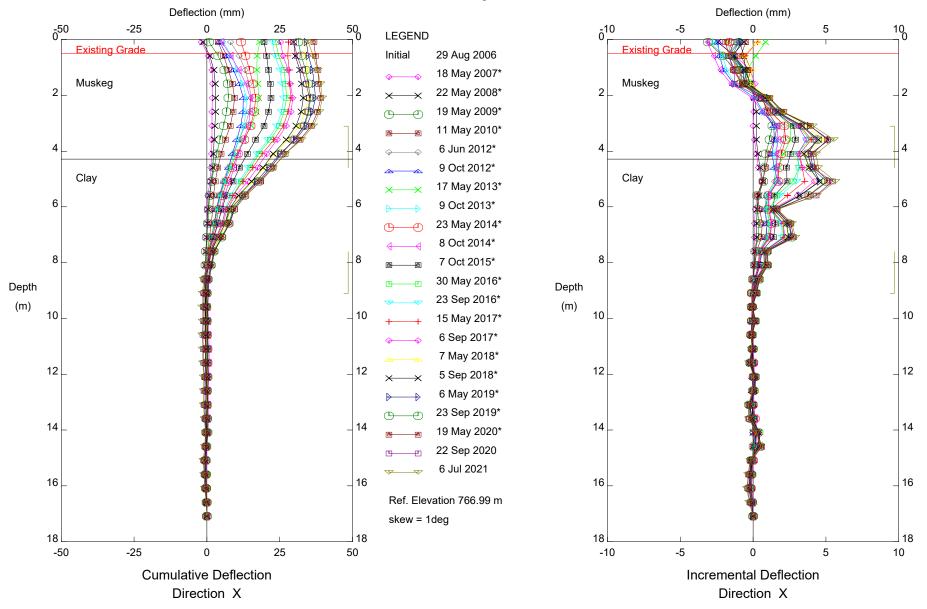
NC33, Inclinometer SI-1 Alberta Transportation

Sets marked \* include zero shift and/or rotation corrections.



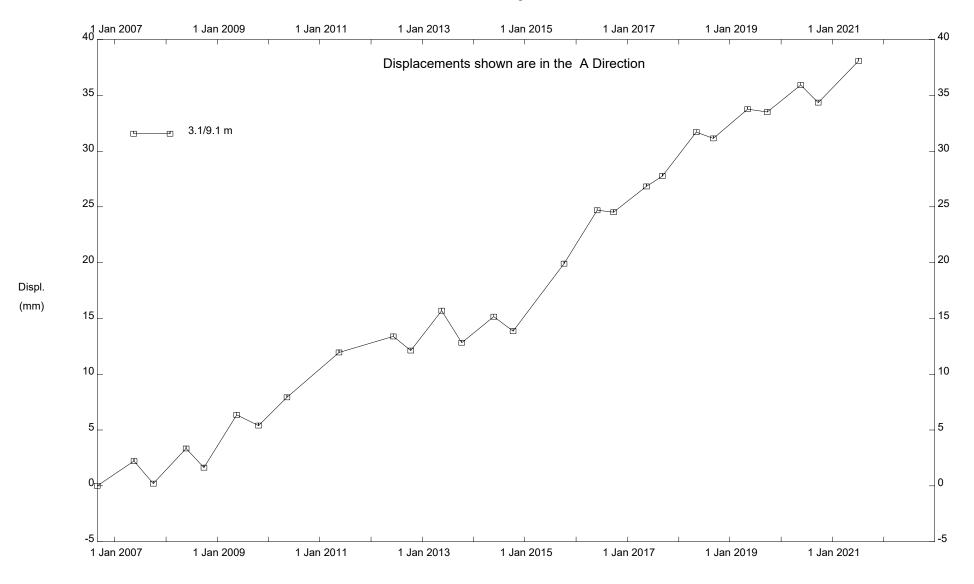
NC33, Inclinometer SI-1 Alberta Transportation

Sets marked \* include zero shift and/or rotation corrections.



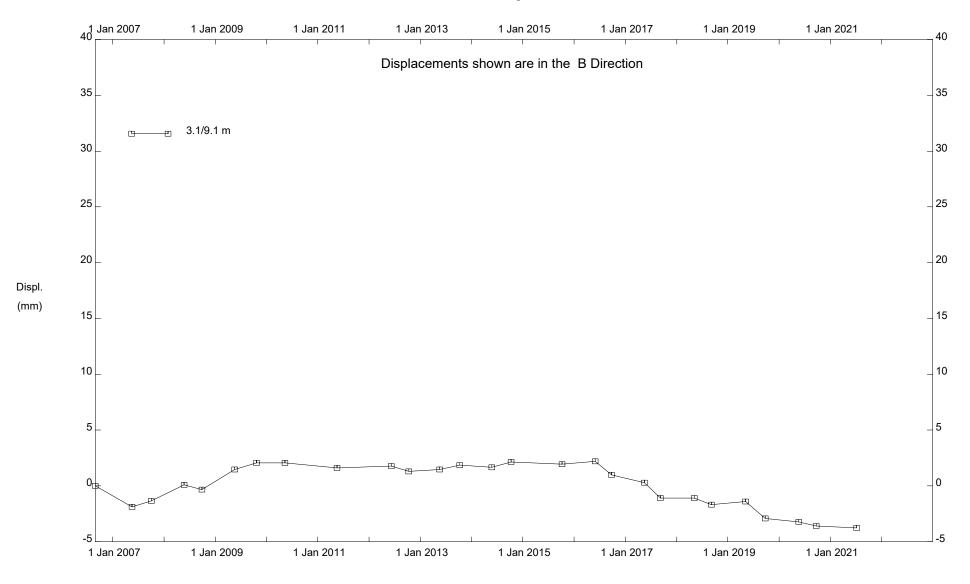
NC33, Inclinometer SI-1 Alberta Transportation

Sets marked \* include zero shift and/or rotation corrections.



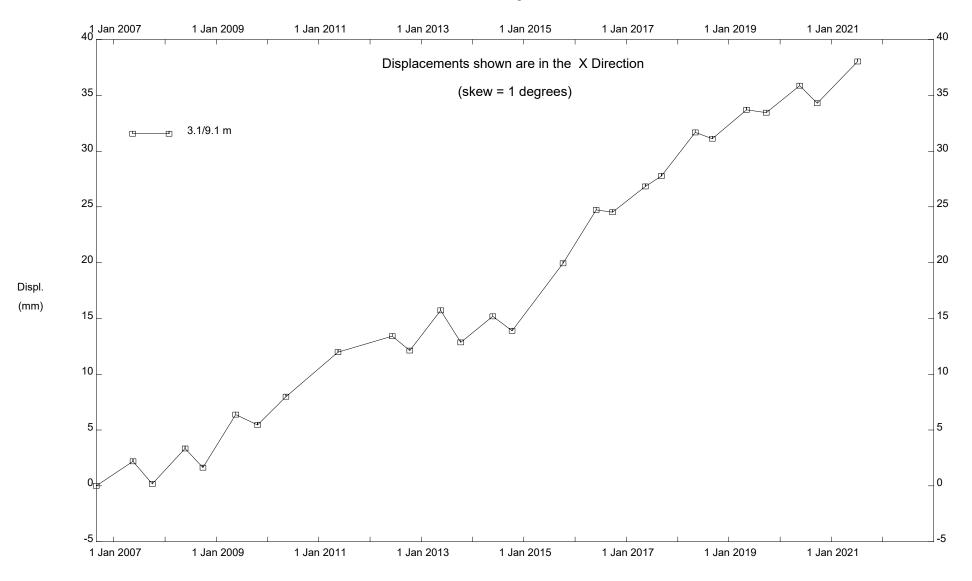
NC33, Inclinometer SI-1

Alberta Transportation



NC33, Inclinometer SI-1

Alberta Transportation



NC33, Inclinometer SI-1

Alberta Transportation

# PNEUMATIC PIEZOMETER PN1 (30247)







